

Use of mineralized artesian water to organize irrigated crop farming in the Kyzylkum Uzbekistan - Central Asia Countries' Initiatives for Land Management (CACILM)

### Cultivating several food and forage crops in the Kyzylkum desert using mineralized irrigation water from a flowing artesian well

Pasture-based livestock production is an important component of Uzbekistan's agricultural sector, producing more than 60% of all the livestock output. Concentrated on an area of 17,5 mln. ha, it is based on the full or partial pasture keeping of animals. Assuming that the average pasture's productivity is 1,7 centners/ha (100%), forage availability during spring is 80%, 100 % in the summer & autumn & 60-65% during winter. Total forage shortage in the Kyzylkum desert is about 540 thousand tons (15% of total demand). Considering this, production of reserve stock of forage is a relevant task. The Kyzylkum desert has artesian wells, which each produce 13-15 l/s. Water in the wells has neutral acidity (pH-7,4) & medium salinity (Ec= 5.6-8.3 ds/m). The technology of salinity tolerant crops (halophytes) for livestock forage was introduced on the basis of irrigation using water from these wells. The suitability of these feeds to various groups of livestock animals was determined and a system of pre-feeding preparation was developed, taking into account the mineralization of irrigation water and quality of the halophytes. The purpose of this technology is land improvement through retention of topsoil,

rehabilitation of vegetation cover, prevention of overgrazing through reducing livestock pressure by organizing irrigated forage production.

The agricultural processes for establishing irrigated land are traditional and include plot leveling, plowing, chiseling, harrowing, sowing, cutting irrigation furrows and caring for the plantation. The following forage crops were successfully tested: winter cereal crops (Movlono barley, Kyrgyzskaya-1 rye, Prag Serebristy triticale, Kroshka millet), forage crops (Belozubaya maize, Aip-13150 pearl millet, Oq Zhuhori and Venichnoe sorghum, Sudan grass, Tashkentskaya and Eureca alfalfa, D-1 and D-2, common licorice) & forage halophytes (K. scoparia (L.) Schrad, Bassia hyssopifolia (Pallas) O. Kuntze, S. altissima & Climacoptera lanata).

Using mineralized waters for irrigation is only possible in soils with a light texture The introduction of crop rotation with halophytes, which remove up to 40% of salts from the soil, is also mandatory for the ecologically sustainable application of saline water. Traditionally livestock production is the main source of income for the population of the Kyzylkum and important to create family savings. To improve their livelihoods, livestock numbers are increased without consideration of the area or condition of pastures. Unsystematic grazing and pasture use beyond its capacity threatens biodiversity. Forage production facilitates the creation of a reserve stock of forage and alleviates pressure on the pastures. There are 63 artesian wells in the Kanimekh district, which can be used for irrigated crop farming on an area of 350-400 ha. In the Kyzylkum desert, this technology may be introduced on an area of 25 000 ha.

**left:** General view of artesian well and irrigation water intake (Photo: A.Rabbimov) **right:** Field of halophytes irrigated using plastic chute for furrow irrigation (Photo: A.Rabbimov)

Location: Uzbekistan / Navoi oblast Region: Kanimekh district Technology area: 0.03 km<sup>2</sup> Conservation measure: agronomic, management Stage of intervention: prevention of land degradation Origin: Developed through experiments / research, 10-50 years ago; externally / introduced through project, recent (<10 years ago) Land use type: Grazing land: Extensive grazing land Land use: Grazing land: Extensive grazing land (before), Grazing land: Intensive grazing/ fodder production (after) Climate: WOCAT database reference: UZB003e

Related approach: Compiled by: Rustam Ibragimov, CACILM MSEC Date: 15th Sep 2011

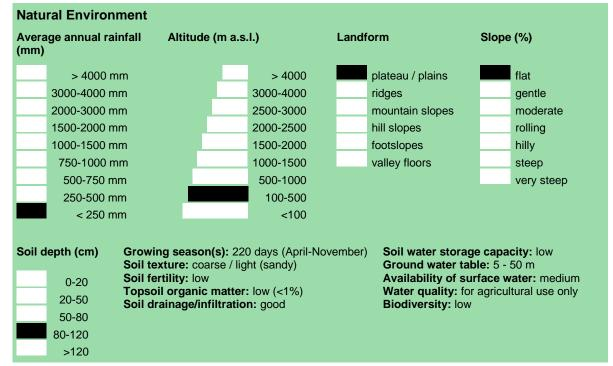


# Classification

**Land use problems:** Low quality soils and an arid climate A low natural fertility level of desert soils and extremely arid conditions (low precipitation, low air humidity and high summer temperatures)

Land use	Climate	Degradation	Conservation measure
Extensive grazing land Grazing land: Extensive grazing land (before) Grazing land: Intensive grazing/ fodder production (after) extensive grazing land rainfed		Biological degradation: reduction of vegetation cover	agronomic: Vegetation/soil cover management: Change of land use type
Stage of intervention	Origin		Level of technical knowledge
Prevention Mitigation / Reduction Rehabilitation		initiative s / Research: 10-50 years ago ntroduced: recent (<10 years	Agricultural advisor Land user
Main causes of land degradation: Direct causes - Human induced: overgrazing Direct causes - Natural: droughts			
Main technical functions: - improvement of ground cover - increase in organic matter - increase in nutrient availability recycling,) - promotion of vegetation specie (quality, eg palatable fodder) - Crop rotation includes halophy	es and varieties	Secondary technical function	s:

## Environment

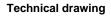


Tolerant of climatic extremes: temperature increase, seasonal rainfall increase, seasonal rainfall decrease, heavy rainfall events (intensities and amount), wind storms / dust storms, droughts / dry spells, decreasing length of growing period Sensitive to climatic extremes: floods

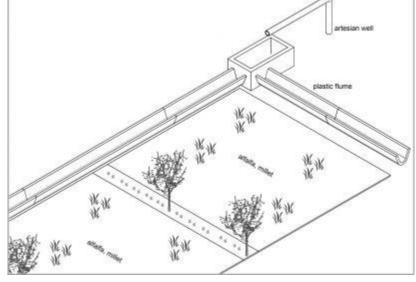
If sensitive, what modifications were made / are possible: The technology is stable regardless of climate change, since it is based on flowing wells, which are a guaranteed source of water. The crops grown are also biologically adapted to unfavorable desert conditions (dry winds, droughts, high temperatures, etc.).

## Human Environment

ng land per ehold (ha)	Land user: cooperative, medium scale land users, common / average land users, mainly men	Importance of off-farm income: less than 10% of all income: Access to service and infrastructure:
<0.5	<b>Population density:</b> < 10 persons/km2	low: employment (eg off-farm), market,
0.5-1	Annual population growth: 1% - 2% Land ownership: state	drinking water and sanitation, financial services; moderate: health, education,
1-2	Land use rights: leased (Shirkats (large	technical assistance, energy, roads &
2-5	agricultural cooperatives) are granted public land for permanent ownership,	transport Market orientation: mixed (subsistence
5-15	which is then assigned to the shirkat	and commercial)
15-50	members under rent conditions)	Livestock density: 10-25 LU /km2
50-100	Water use rights: (Shirkats (large agricultural cooperatives) are granted	
100-500	public land for permanent ownership,	
500-1,000	which is then assigned to the shirkat	
1,000-10,000	members under rent conditions) Relative level of wealth:	
>10,000		



Water from a flowing well is supplied by gravity via a ditch or plastic chute assembly with outlets feeding the irrigation furrows. (R.Ibragimov)



## Implementation activities, inputs and costs

Establishment activities	Establishment inputs and cos	ts per ha	
- Mobile irrigation plastic chute assembly	Inputs	Costs (US\$)	% met by land user
	Equipment		
	- Mobile irrigation plastic chut	910.00	0%
	TOTAL	910.00	0.00%

## Maintenance/recurrent activities

- Leveling, plowing, compactor, cutting irrigation furrows

- Sowing
- Caring for plantations (irrigations)
- Mowing

# Maintenance/recurrent inputs and costs per ha per year

Inputs	Costs (US\$)	% met by land user
Labour	1818.16	100%
Equipment		

- Protection of the site	- machine use	189.60	100%
	Agricultural		
	- seeds	69.90	0%
	- fertilizer	26.60	100%
	TOTAL	2104.26	96.68%

#### Remarks:

Using plastic chutes for long-line furrow irrigation is not a mandatory element of the technology. In general, the technology is very cheap. The largest cost incurred is the hiring of labour to care for the seedlings during the vegetation period.

The cost was estimated for 1 hectare (as of 2009).

## Assessment

Impacts of the Technology		
Production and socio-economic benefits	Production and socio-economic disadvantages	
<ul> <li>++ increased fodder production</li> <li>++ increased animal production</li> <li>++ increased farm income</li> </ul>		
Socio-cultural benefits	Socio-cultural disadvantages	
<pre>++ improved food security / self sufficiency improved health</pre>		
Ecological benefits	Ecological disadvantages	
<ul> <li>+++</li> <li>increased soil moisture</li> <li>increased biomass above ground C</li> <li>increased nutrient cycling recharge</li> <li>increased soil organic matter / below ground C</li> <li>reduced soil loss</li> </ul>	+++ increased salinity	
Off-site benefits	Off-site disadvantages	

Contribution to human well-being / livelihoods

+ + An increase in livestock production due to improved forage availability facilitates an increase in the shirkat farm's income, and therefore, the livelihoods for its members is improved

### Benefits /costs according to land user

Benefits compared with costs	short-term:	long-term:
Establishment	very positive	very positive
Maintenance / recurrent	positive	very positive

Short-term: forage production, vegetables and melons, providing livestock with wholesome food during autumn and winter and food products to the population Long-term: preservation and increase of biodiversity, reduction in the pressure on pastures.

### Acceptance / adoption:

100% of land user families (20 families; 100% of area) have implemented the technology with external material support.

There is no trend towards (growing) spontaneous adoption of the technology. due to a lack of farming standards in the local population's traditional livestock production

# **Concluding statements**

Strengths and →how to sustain/improve	Weaknesses and →how to overcome
No special investment is required to introduce the	Lack of agricultural machinery personally owned by the

technology  $\rightarrow$ To promote and persuade farmers to engage in pastoral irrigated fodder production

Quick income generation; Up to 1.5 million Sum of net profit per hectare can be generated →Perform all the activities provided measures technology to observe crop rotation

Locally available resources and materials are used → Use offered salt-tolerant varieties the technology of fodder crops

Availability of a guaranteed source for irrigation water provides for the sustainability of production  $\rightarrow$ Use recomendations in irrigation mineralized artesian waters

Creates employment opportunities, increases employment and production growth  $\rightarrow$ To promote and persuade farmers to engage in pastoral irrigated fodder production

Quick income generation and low level of investment into the technology →Training in irrigated agriculture and apply knowledge in practice local land users involved in livestock production → Farmers association into groups for the joint acquisition of equipment

Lack of farming standards and experience among the local population traditionally practicing livestock production →Training in irrigated agriculture, promotion of technology

Possible tendency to soil salinization → Strict adherence to recommendations for crop rotation. Monitoring of soil salinity

Lack of equipment and farming traditions  $\rightarrow$ Change the mentality and habits



Copyright (c) WOCAT (2007)